





'Lower' Terminus Terrace, Southampton

Arboricultural Report

August 2013 Southampton City Council



'Lower' Terminus Terrace, Southampton

Arboricultural Report

August 2013

Southampton City Council



Issue and Revision Record

RevisionDateOriginatorCheckerApproverDescriptionA27.08.13C.UdenB.MacFarlane/
R. LennonK.Hampton
R. LennonFinal

This document is issued for the party which commissioned it and for specific purposes connected with the above-captioned project only. It should not be relied upon by any other party or used for any other purpose.

We accept no responsibility for the consequences of this document being relied upon by any other party, or being used for any other purpose, or containing any error or omission which is due to an error or omission in data supplied to us by other parties

This document contains confidential information and proprietary intellectual property. It should not be shown to other parties without consent from us and from the party which commissioned it.



Content

Chapter	Title	Page
Executive	Summary	1
	·	
1.	Introduction	2
1.1	Terms of Reference	2
1.1.1	Scheme Description	_
1.2	Scope of Work and Methodology	
1.3	Limitations of Survey	
2.	Tree Summary	5
2.1	Site Description	5
2.2	Tree Overview	
3.	Implications for Proposal	8
3.1	Risk to trees from general construction activities	8
3.2	Protection of Root Protection Area (RPA)	
3.3	Tree Protection Orders (TPO) and Conservation Areas (CA)	
3.4	Proposed actions for the trees associated with the Scheme	
3.5	Mitigation for Tree Loss	
4.	Recommendations – preventing damage to retained trees.	11
4.1	Tree Works	11
4.2	Protective Barriers	11
4.3	Storage of Materials	11
4.4	Contractor's Compliance	11
4.5	Arboricultural Inspection	
5.	Conclusion	12
Appendic	ces	2
Appendix A.		1
A.1.	Southampton Eastern Cycle Route (Phase 1a – South)	
A.2.	Central Bridge/ Terminus Terrace Road Closure Traffic Management	
A.3.	Tree Constraints Plan	
Appendix B.	Key to Tree Survey Schedule	
	: Key to Common and Scientific name	
	Tree Survey Schedule	
	Root Protection Area	
	TPO and CA information	
F.1.	TPO information	
F.2.	Conservation Area information	
Appendix G	. Glossary	
	References	13

'Lower' Terminus Terrace, Southampton





Executive Summary

Mott MacDonald Ltd has been commissioned by Southampton City Council (SCC) to undertake an Arboricultural Survey to support a combination of works proposed to Central Bridge.

This survey is not, nor should be taken to be, a full or thorough assessment of the health and safety of trees on or adjacent to the site, and therefore it recommended that detailed tree inspections are undertaken on a regular basis with the express purpose of complying with the land owners' duty of care and satisfying health and safety requirements.

The proposed works are located adjacent to the Oxford Street Conservation Area. No trees affected by the Scheme are subject to Tree Preservation Orders (TPOs).

The trees likely to be affected by the proposed Scheme have been assessed for their physiological and structural condition, and given a retention category in accordance with Table 1 – Cascade Chart for Tree Quality Assessment, BS 5837:2012 Trees in relation to design, demolition and construction – Recommendations.

- Sixteen individual trees were surveyed in relation to the Scheme. Of these trees:
- 15 trees have been assessed as Grade B (i.e. trees of moderate quality and value); and.
- 1 individual tree as Grade C (i.e. trees of low quality and value);
- A total of two individual trees (T1-T2) will need to be removed to facilitate construction of the Scheme. The trees for removal comprise one category B tree and one category C tree (T2).
- Fourteen trees will require minor pruning works to provide the appropriate vertical clearance of 5.2m over the carriageway.

There is potential for nesting birds in the vegetation on site and appropriate checks should be carried out prior to commencement of works. .

No recommendations have been made to install protective barriers during the construction works. However, all works must proceed in accordance with Section 4 of this report.

Directly following the completion of the Scheme, an Arboriculturalist should be commissioned to look for any accidental damage and/or signs of intolerance to the change in conditions relating to retained trees within the site as a result of this development.

Initial recommendations for mitigation tree planting have been detailed within Section 3.5.



1. Introduction

1.1 Terms of Reference

Mott MacDonald has been commissioned to undertake an Arboricultural Survey to support a combination of works to Central Bridge as outlined below. This Report covers the trees identified on 'Lower' Terminus Terrace only as illustrated in the Tree Constraints Plan in Appendix A.

1.1.1 Scheme Description

The works proposed to Central Bridge comprise elements of three Schemes, Central Bridge maintenance works (to include carriageway resurfacing, waterproofing and work to the underside of the bridge), Platform Road (to include junction improvements at Bernard Street and Terminus Terrace) and Southampton Eastern Cycle Route works (to include the installation of signage and the construction of a dedicated cycleway). A plan of Phase 1a of the Eastern Cycle Route works is included in Appendix A, Figure A.1 and the overall extent of the works to Central Bridge is highlighted in the hatched area in Figure A.2.

In order to undertake these works the temporary closure of Central Bridge would be required. To mitigate this temporary closure and the associated impact on local traffic, it is proposed that the stopped up Terminal Terrace is temporarily reopened and traffic diverted. Refer to the red Traffic Diversion Route illustrated in Figure A.2, contained in Appendix A. This report is associated with the temporary re-opening of 'Lower' Terminal Terrace.

1.2 Scope of Work and Methodology

The survey was carried out by a Mott MacDonald qualified Arboriculturalist, on Wednesday 7th August 2013 to assess the quality and value of the principal trees in or adjacent to the proposed Scheme footprint. The tree data contained within the Tree Survey Schedule (Appendix D) was recorded by a visual survey from ground level and no invasive tree inspection measures were employed.

The objective of this report is to provide a balanced judgement of the site to allow the development to be integrated with the trees in this location. The assessment process categorises the trees onsite to select the trees appropriate for retention, reviews the options for incorporating these trees within the developed landscape, and provides a methodology for tree protection during construction. The survey provides comment on the general quality of the trees but does not constitute a full or thorough assessment of the health and safety of trees on or adjacent to the site.

The recommended actions for the existing trees have been stated in Section 3 with the full Tree Survey Schedule and categorisation of the trees in their existing context stated in Appendix D. The Root Protection Area (RPA) calculations are contained in Appendix E.

In accordance with BS 5837:2012, the following information was recorded for each tree:

a) Sequential reference number (to be recorded on the tree survey plan).

'Lower' Terminus Terrace, Southampton



- b) Species listed by common, with key provided to scientific name.
- c) Height (metres).
- d) Stem diameter (millimetres) in accordance with annex C of *BS 5837:2012 (Trees in Relation to design, demolition and construction Recommendations)*. The stem diameters of single stemmed trees were measured at 1.5 metres above ground level and multi-stemmed trees measured in accordance with Annex C.
- e) Branch spread (metres), taken as a minimum at the four cardinal points, to derive an accurate representation of the crown (plotted on the tree survey plan).
- f) Existing height (metres) above ground level of:
 - 1. First significant branch; and
 - 2. Canopy.
- g) Life stage is recorded as:
 - I. Y: Young trees or newly planted trees;
 - II. SM: Semi-mature trees within 1st third of their life expectancy;
 - III. EM: Early mature trees within 2nd third of their life expectancy;
 - IV. M: Mature trees aged within final third of their life expectancy;
 - V. OM: Over-mature declining or moribund trees of low vigour; and,
 - VI. V: Veteran trees specimens exhibiting features of biological, cultural or aesthetic value that are characteristic of, but not exclusive to, individuals surviving beyond the typical age range for the species concerned.
- h) General observations, particularly of structural and/or physiological condition (e.g. the presence of any decay and physical defect), and/or preliminary management recommendations.
- i) Estimated remaining contribution, in years (<10, 10+, 20+, 40+).
- j) Retention category has been recorded as A, B, C or U in accordance with Section 4.5 and Table 1 and Table 2 of BS 5837:2012 (Appendix B), to be recorded on the tree survey plan. This gives an indication as to each tree's arboricultural, landscape and cultural value and significance, and also its suitability for retention in the context of the proposed redevelopment of the site. The sub-categories [1 Arboricultural values; 2 Landscape values and 3 Cultural values, including conservation] are included where considered necessary to clarify why a tree has been assigned to a particular retention category. These categorisation criteria are summarised below:
 - i. A: Trees of high quality and value whose retention is most desirable (suggested minimum contribution 40 years);
 - ii. B: Trees of moderate quality and value whose retention is desirable if practicable (suggested minimum contribution 20 years);



- iii. C: Trees of low quality and value or limited long-term potential, which could be retained if not in conflict with development proposals or young trees with a stem diameter of less than 150 millimetres (suggested minimum contribution 10 years); and,
- iv. U: Trees requiring removal irrespective of any development proposals due to significant structural defects, irreversible decline or with a very short-term life expectancy of less than 10 years.

The Root Protection Area has been calculated in accordance with Section 4.6 of BS 5837:2012. The two measurements provided are a 'Root Protection Radius (m)' (circle centre on the tree) and an overall 'root protection area (m^2) '.

1.3 Limitations of Survey

The survey only encompassed the trees likely to be affected by the proposed Schemes (refer to Appendix A Figure A.3 for extent of site).

This report has been prepared in accordance with BS5837:2012. It is not, nor should it be taken to be, a full or thorough assessment of the health and safety of trees on or adjacent to the site. It recommended that a full tree survey should be undertaken on a regular basis to satisfy health and safety requirements.



2. Tree Summary

2.1 Site Description

The immediate proposed works site consists of footway along Terminus Terrace, adjacent to the Central Bridge which rises up immediately adjacent to the trees, affectively forming a retaining wall within 2m of the trees stem. There is also small open area of hard paving with two further street trees and a bench facing south.

2.2 Tree Overview

The trees on site are mainly of semi mature to early mature and are well established within the local landscape. Sixteen trees were surveyed as part of the works. The majority of the trees are lime trees running in a linear fashion along Terminus Terrace itself. Three other trees were also surveyed including whitebeam, field maple and london plane.

Of the trees surveyed, the following categories were assigned in accordance with BS 5837:2012 (Tables 1 & 2 – Cascade chart for tree quality assessment):

Table 2.1: Summary of BS 5837:2012 tree categories assigned to the surveyed trees

Tree Category	Description	Number surveyed
Category A	Trees of high quality and value	0 individual trees
Category B	Trees of moderate quality and value	15 individual trees
Category C	Trees of low quality and value	1 individual tree
Category U	Trees for removal	0 individual trees



Photo 2.1: Looking east towards T1 and T2



Photo 2.3: Looking south east towards T4-T7





Photo 2.5: T16 in foreground. T15 and T14 beyond.



Photo 2.2: Looking south towards T3



Photo 2.4: Looking north along Terminus Terrace



Photo 2.6: Looking north along Central Bridge





Photo 2.7: Looking north along Central Bridge



Photo 2.8: Looking south along Central Bridge





3. Implications for Proposal

3.1 Risk to trees from general construction activities

Trees can be easily damaged by construction processes, with both the tree roots and the main structure of a tree susceptible to a range of impacts. Root damage can affect the anchorage and stability of the tree, as well as preventing or inhibiting the absorption of water and nutrients. Damage to the trunk and branches leaves the tree more exposed to disease and decay.

Activities that can cause damage to tree roots include:

- Trenches:
- Alterations in soil level;
- Non-porous surfaces;
- Compaction of soil;
- Changes in soil hydrology;
- Root exposure;
- Soil pollution (i.e. oil spill, incorrect application of herbicide and/or other chemicals); and
- Fires.

Activities that can cause damage to tree trunks and branches include:

- Pressure from materials stored against trunks;
- Physical impact from plant and equipment;
- Incorrect pruning;
- Exposure of bark or leaves to chemicals; and
- Damage to bark from mowers and strimmers.

3.2 Protection of Root Protection Area (RPA)

Working anywhere in the vicinity of trees is likely to cause some root damage due to the fact that in the order of 80% of the roots of any tree will occur within the upper 600mm of the soil. Roots will spread out for a considerable distance from a tree and may be encountered at a distance beyond the canopy spread of a tree. Where construction activities are proposed within the rooting zone of trees, the potential for significant damage exists.

Section 4.6 of BS 5837:2012 prescribes a methodology for the calculation of a Root Protection Area (RPA). The RPA represents the minimum area that should be retained undisturbed around a tree or trees for the avoidance of an unacceptable degree of root disturbance. The required RPA of any tree is calculated, and plotted as a circle centred on the base of the stem. Where pre-existing site conditions or other factors indicate that rooting has occurred asymmetrically, a polygon of equivalent area should be produced. Modifications to the shape of the RPA should reflect a soundly based arboricultural assessment of likely root distribution.

RPA calculations for this site are provided in Appendix E.



3.3 Tree Protection Orders (TPO) and Conservation Areas (CA)

The principal road associated with the works does not fall within a Conservation Area. However, the works are located adjacent to the boundary of the Oxford Street Conservation Area at the Terminus Terrace and Bernard Street junction as illustrated in Appendix F.

The Southampton City Council Trees, Allotments, Park Improvements and Natural Environment Team has confirmed that there are no Tree Preservation Orders (TPOs) on Terminus Terrace between Marsh Lane and Bernard Street. However, as the trees are Southampton City Council owned, any works to the trees would require prior permission from Southampton City Council.

3.4 Proposed actions for the trees associated with the Scheme

In considering the proposed Scheme in the context of the existing site, the following table details the recommended actions to ensure effective integration between the natural and built environment.

Table 3.1: Proposed actions to be taken for trees likely to impacted by the Scheme

Tree Ref	Species	TPO	CA	Recommended Action
T1	Whitebeam	No	No	Fell: trees fall within immediate Scheme footprint associated with the opening up of the stopped up section of carriageway.
T2	Field maple	No	No	Fell: trees fall within immediate Scheme footprint associated with the opening up of the stopped up section of carriageway.
Т3	London Plane	No	No	Retain: prune to achieve 5.2m clearance above carriageway (minor works). No tree protection required.
T4	Lime	No	No	Retain: prune to achieve 5.2m clearance above carriageway (minor works). No tree protection required.
T5	Lime	No	No	Retain: prune to achieve 5.2m clearance above carriageway (minor works). No tree protection required.
T6	Lime	No	No	Retain: prune to achieve 5.2m clearance above carriageway (minor works). No tree protection required.
T7	Lime	No	No	Retain: prune to achieve 5.2m clearance above carriageway (minor works). No tree protection required.
Т8	Lime	No	No	Retain: prune to achieve 5.2m clearance above carriageway (minor works). No tree protection required.
Т9	Lime	No	No	Retain: prune to achieve 5.2m clearance above carriageway (minor works). No tree protection required.
T10	Lime	No	No	Retain: prune to achieve 5.2m clearance above carriageway (minor works). No tree protection required.
T11	Lime	No	No	Retain: prune to achieve 5.2m clearance above carriageway (minor works). No tree protection required.
T12	Lime	No	No	Retain: prune to achieve 5.2m clearance above carriageway (minor works). No tree protection required.
T13	Lime	No	No	Retain: prune to achieve 5.2m clearance above carriageway (minor works). No tree protection required.
T14	Lime	No	No	Retain: prune to achieve 5.2m clearance above carriageway (minor works). No tree protection required.



Tree Ref	Species	TPO	CA	Recommended Action
T15	Lime	No	No	Retain: prune to achieve 5.2m clearance above carriageway (minor works). No tree protection required.
T16	Lime	No	No	Retain: prune to achieve 5.2m clearance above carriageway (minor works). No tree protection required.

3.5 Mitigation for Tree Loss

The trees for removal are of mixed condition and quality. However, they do provide some landscape value within an urban setting.

The Southampton City Council Tree Officer was contacted in June 2013 and it was agreed that both T1 and T2 would be replaced at the same location or nearby once the proposed road works at Central Bridge are completed in 2014.



Recommendations – preventing damage to retained trees.

4.1 Tree Works

All tree works should comply with any restrictions imposed by the Local Planning Authority and any covenants or by-laws relevant to this site.

All tree work should be carried out during the dormant season between October and March and in accordance with BS 3998:2010 Recommendations for Tree Work and current best arboricultural practice.

It should be noted that the Contractor will be responsible under the Wildlife and Countryside Act 1981, the Conservation of Habitats and Species Regulations 2010, and the Countryside and Rights of Way Act 2000, to take all reasonable action to identify the presence of protected species including nesting birds, bats, dormice and reptiles in the works area/surroundings, and comply fully with the law in relation to impacts associated with any instructed works.

4.2 Protective Barriers

Protective barriers are not recommended as part of the construction works as no impact on the remaining fourteen trees is anticipated as a result of the works.

4.3 Storage of Materials

Storage of materials is to be accommodated away from all trees either on an appropriate area of hard standing or delivered on a "just in time basis" i.e. for same day use.

4.4 Contractor's Compliance

The proximity of the trees for retention in relation to the work area will require the Contractor's strict compliance and cooperation with all aspects of this methodology to enable satisfactory long term coexistence of trees and the development.

4.5 Arboricultural Inspection

On completion of the development, an Arboriculturalist should look for signs of intolerance to the change in conditions and the effect of the development. This inspection should identify any accidental damage to retained trees and identify any resulting additional tree works as appropriate.



5. Conclusion

The trees likely to be affected by the Scheme have been assessed for their physiological and structural condition, and given a retention category in accordance with Table 1 – Cascade Chart for Tree Quality Assessment, *BS 5837:2012 Trees in relation to design, demolition and construction – Recommendations.*

Sixteen individual trees were surveyed in relation to the Scheme. Of these trees:

- 15 individual trees and one tree group as Grade B (i.e. trees of moderate quality and value); and,
- 1 individual tree as Grade C (i.e. trees of low quality and value).

A total of two individual trees (T1-T2) will need to be removed to facilitate construction of the Scheme. The trees for removal comprise one category B tree and one Category C tree.

Fourteen trees will require minor pruning works to provide the appropriate vertical clearance of 5.2m over the carriageway.

There are no TPOs or Conservation Areas on Terminus Terrace between Marsh Lane and Bernard Street; however, as the trees are Council owned, any works to the trees would require prior permission from Southampton City Council.



Appendices

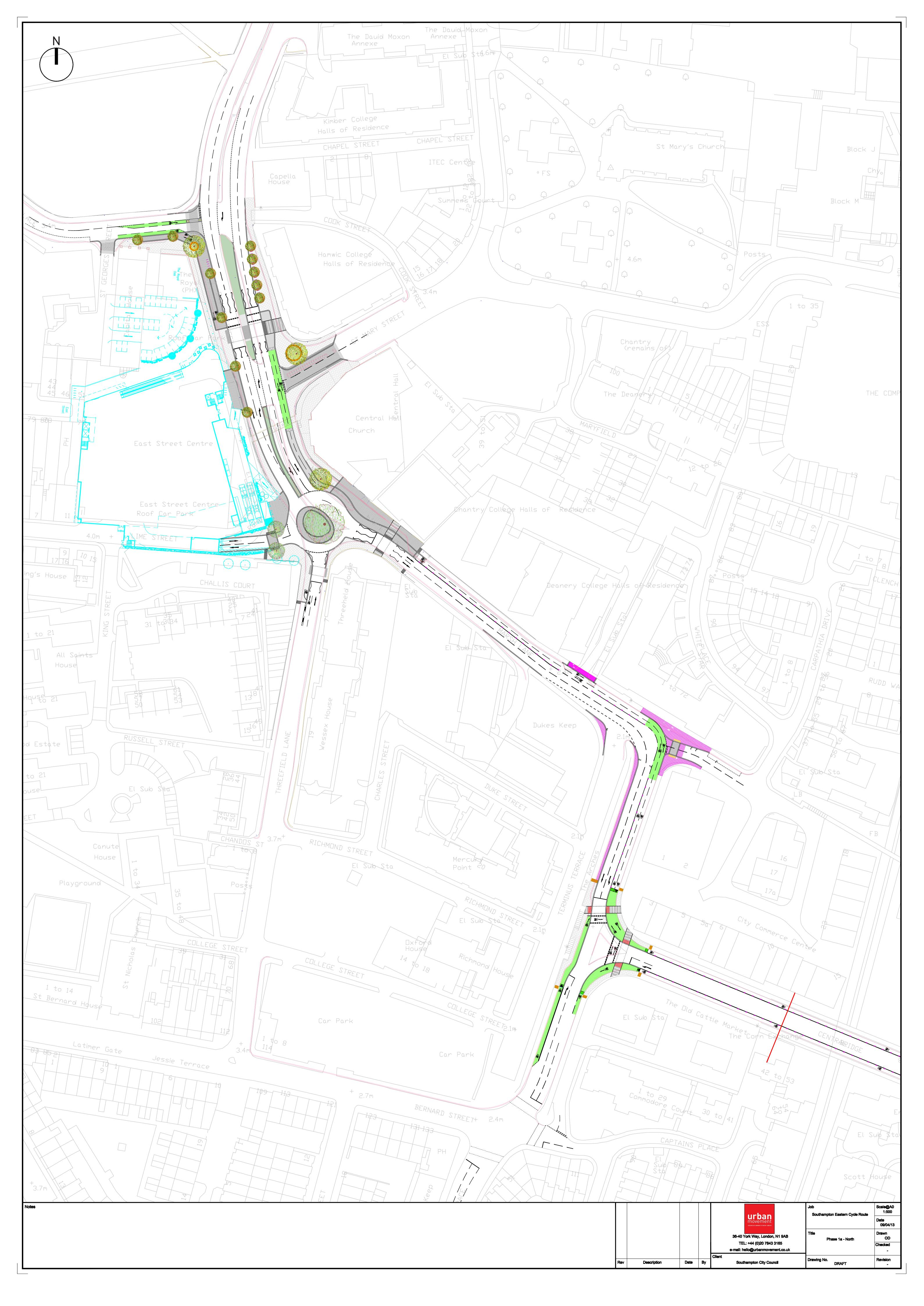
Appendix A.	Drawings
	Key to Tree Survey Schedule
Appendix C:	Key to Common and Scientific name
Appendix D.	Tree Survey Schedule
Appendix E.	Root Protection Area
Appendix F.	TPO and CA information
Appendix G.	Glossary
Appendix H	



Appendix A. Drawings

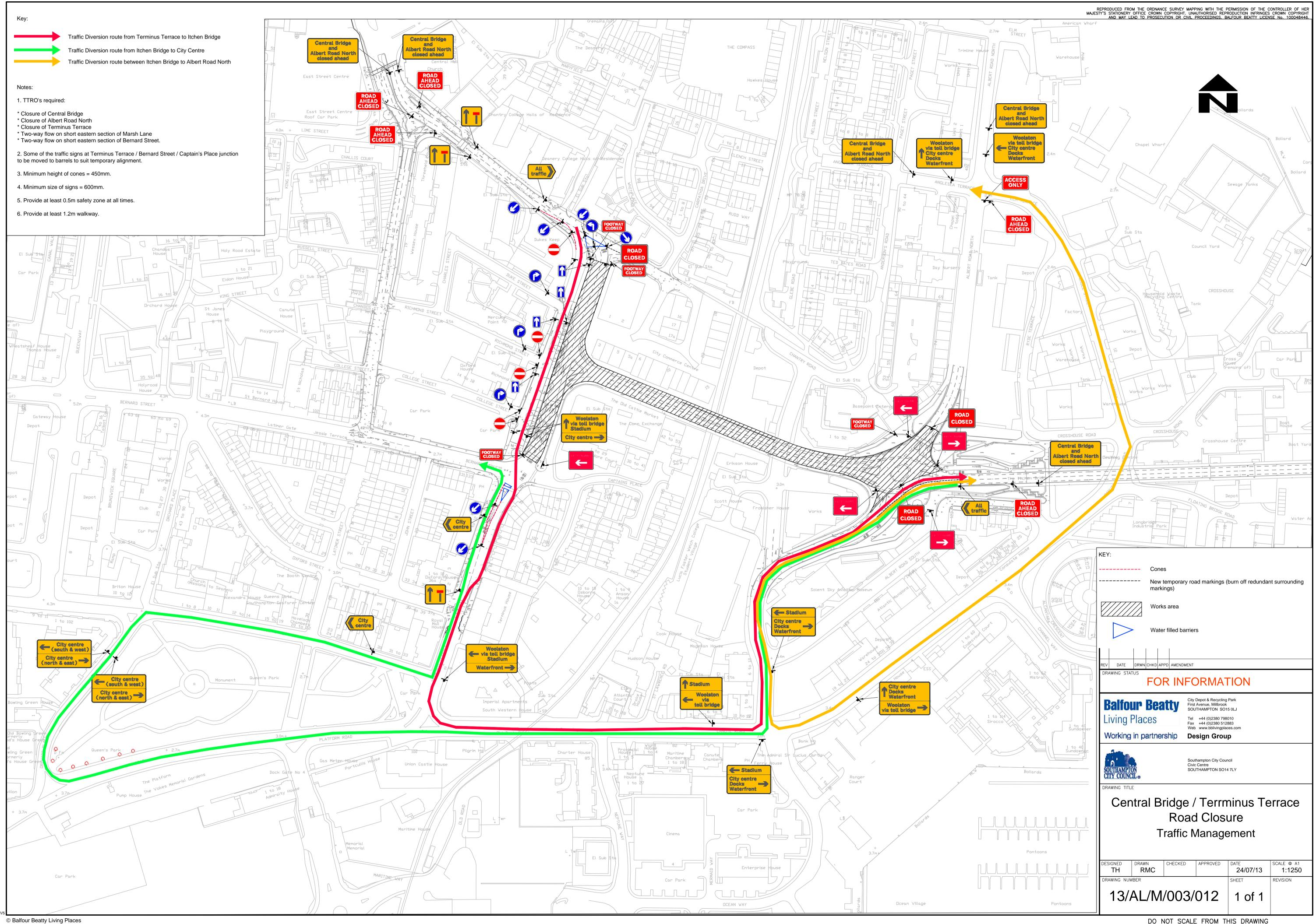


A.1. Southampton Eastern Cycle Route (Phase 1a – South)



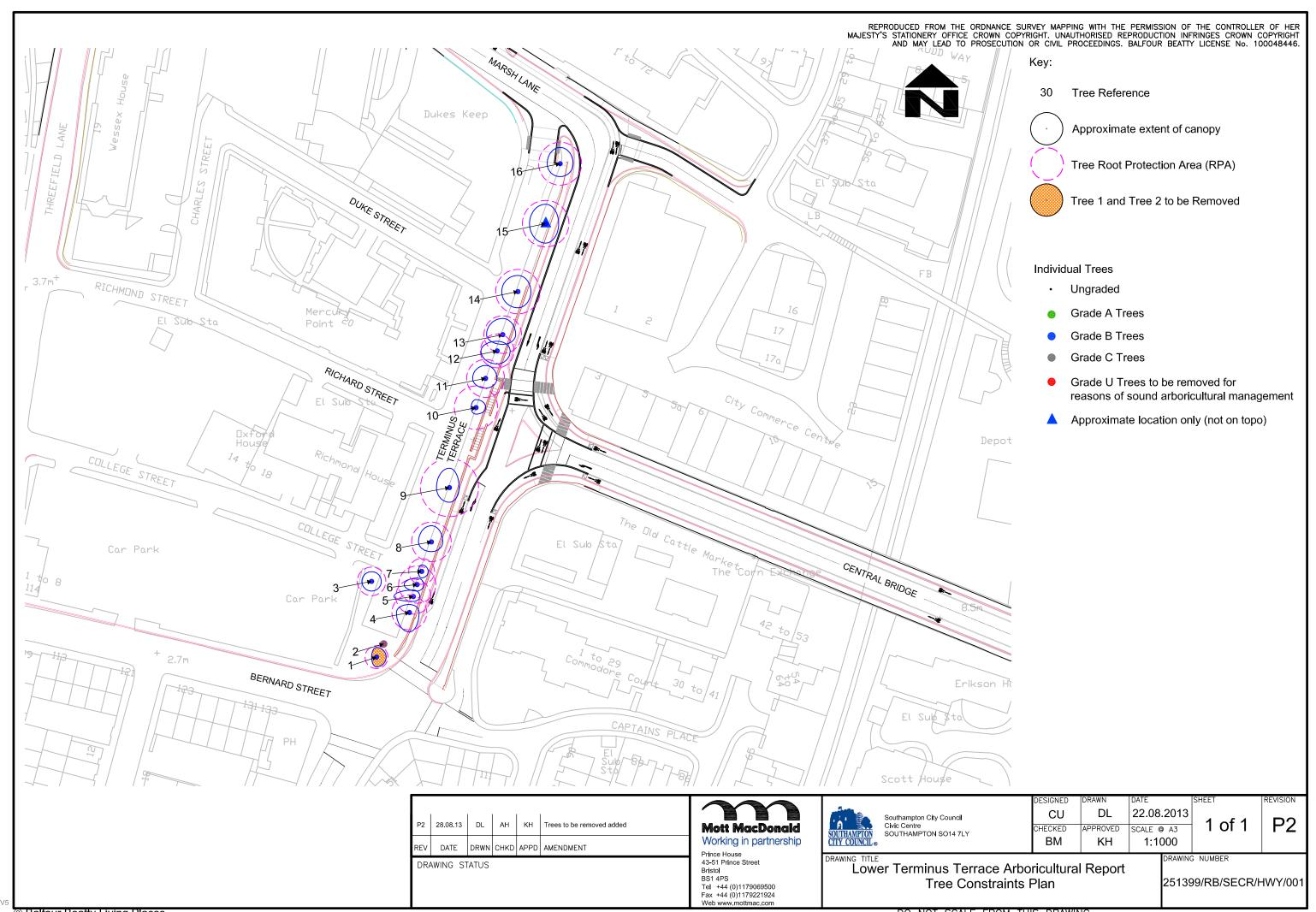


A.2. Central Bridge/ Terminus Terrace Road Closure Traffic Management





A.3. Tree Constraints Plan





Appendix B. Key to Tree Survey Schedule



Key to Tree Survey Schedule					
Tree Reference	Unique reference or Tree Tag number, identifying each tree and/or tree group on the accompanying plan/s.				
Species	Tree	Tree species giving the vernacular and full botanic name.			
Height	Reco	orded in metres, measured in m from the base of the tree.			
Stem Diameter		trunk diameter measured at 1.5m above ground level (on sloping ground above highest ground level) or immediately above root flare for stemmed trees. Expressed in millimetres. (est) dimension estimated; (av) average or max maximum dimension used in groups.			
Branch Spread		canopy extent taken from centre of tree trunk to edge of general canopy line along the four principal points of the compass (note this nce is to the general canopy line in certain cases and that an exceptional or etiolated branch may extend beyond stated figure).			
Crown Clearance	clear	ing height above ground level of 1) first significant branch and direction of growth (e.g. 2.4 N); and 2) canopy, to inform on ground rance, crown/stem ratio and shading. Measured in m (rounded up to nearest half metre for dimensions up to 10m and up to nearest metre mensions over 10m.			
	ı	nated life expectancy assessed in accordance with figures provided in Arboricultural Association Leaflet No. 4 tree Management. Note: e age classes may be pre-fixed with 'Early' or 'Late' in the Tree Survey Schedule to provide a more accurate indication of age.			
	Y	Young:within first third of normal life expectancy.			
	SM	Semi Mature; within second third of normal life expectancy.			
Life Stage	М	Mature: within final third of normal life expectancy.			
	ОМ	Over Mature: senescent trees nearing end of their anticipated life expectancy.			
	v	Veteran: exhibiting features of biological, cultural or aesthetic value characteristic of individuals surviving beyond typical age range			
	D	Dead.			
General Observations	Observations particularly of structural and/or physiological condition (e.g. the presence of any decay and physical defect), and/or preliminary management recommendations.				
Estimated Remaining Contribution	Relates to the potential life expectancy of the tree in its current setting, shown in years as one of the following categories: <10; 10 to 20; 20 to 40; and, 40+.				
	Tree categorisation as defined by Table 1 – Cascade chart for tree quality assessment of British Standard 5837:2005. Decisions regarding which trees are to be retained should be influenced by their retention categories as suggested below.				
	A	Trees of high quality and value; > 40 years contribution remaining; marked light green on plan. Category is sub-divided as follows: 1 particularly good example; essential component of group e.g. in avenues; 2 screening value, particular visual importance 3 significant conservation, historical, commemorative or other value (includes veteran or wood pasture trees). Tree retention is highly desirable: significant amendments to any proposed development should be considered before removing these trees			
Category Grading in accordance with Table 1 (BS 5837:2012)	В	Trees of moderate quality and value with a significant life expectancy; > 20 years contribution remaining; marked mid-blue on plan. Category sub-divided as follows: 1 Trees that may be of impaired condition in relation to trees in category above; 2 Trees present in numbers/groups attracting higher collective rating; internal to site, of limited visual impact to locality; 3 Trees with clear conservation or cultural benefits. Tree retention is desirable: amendments to any proposed development should be considered before removing these trees.			
	С	Trees of low quality and value; >10 years contribution remaining; marked grey on plan. Includes young trees below 150mm diameter (to which consideration for transplanting should be given). Note that "C" trees will usually not be retained where they would impose a significant constraint on development. Category sub-divided as follows: 1 Trees not qualifying in higher categories; 2 Trees within groups of low landscape value, having limited screening value; 3 Trees with very limited conservation or other cultural benefits. Trees could be retained however the removal of some of these trees should be considered acceptable if required to facilitate any proposed development.			
	U	Trees for removal; those in such a condition that are dead, dying, dangerous, severely suppressed or where any existing value would be lost within 10 years; marked dark red on plan. These trees should be removed or treated in such a way as to make them safe where they have high ecological value or benefits.			



Appendix C: Key to Common and Scientific name

Table 0.1: Native Trees

Tree Group	Common	Name Scientific Name
Alder	Common alder	Alnus glutinosa
Apple	Crab apple	Malus sylvestris
Ash	Common ash	Fraxinus excelsior
Birch	Silver birch	Betula pendula
	Downy birch	Betula pubescens
Beech	European beech	Fagus sylvatica
Box	Box	Buxus sempervirens
Cherry and Plum	Wild cherry	Prunus avium
	Bird cherry	Prunus padus
	Blackthorn	Prunus spinosa
Elm	Wych elm	Ulmus glabra
	Smooth leaved elm	Ulmus minor, syn. U. carpinifolia
Hawthorn	Common hawthorn	Crataegus monogyna
	Midland hawthorn	Crataegus laevigata
Hazel	Common hazel	Corylus avellana
Hornbeam	European hornbeam	Carpinus betulus
Holly	European holly	llex aquifolium
Juniper	Common juniper	Juniperus communis
Linden - Lime	Small leaved lime	Tilia cordata
	Large leaved lime	Tilia platyphyllos
Maple	Field maple	Acer campestre
Oak	Pedunculate oak	Quercus robur
	Sessile oak	Quercus petraea
Pine	Scots pine	Pinus sylvestris
Poplar	Aspen	Populus tremula
	Black poplar	Populus nigra
Rowan and Whitebeam	European rowan	Sorbus aucuparia
	Common whitebeam	Sorbus aria
	Service tree	Sorbus domestica
	Wild service tree	Sorbus torminalis
Strawberry Tree	Strawberry tree	Arbutus unedo
Willow	Bay willow	Salix pentandra
	Crack willow	Salix fragilis
	White willow	Salix alba
	Almond leaved willow	Salix triandra
Yew	European yew	Taxus baccata

Table 0.2: Naturalised Trees

Tree Group	Common Name	Scientific Name
Cedar	Western red cedar	Thuja plicata
Chestnut	Sweet chestnut	Castanea sativa
Cypress	Lawson's Cypress	Chamaecyparis lawsoniana
	Monterey Cypress	Cupressus macrocarpa
Elm	English elm	Ulmus procera
Fir	Douglas fir	Pseudotsuga menziesii
	Grand fir	Abies grandis
Hemlock	Western hemlock	Tsuga heterophylla
Horse Chestnut	Common horse chestnut	Aesculus hippocastanum
Larch	Japanese larch	Larix kaempferi
	European larch	Larix decidua
Maple	Sycamore	Acer pseudoplatanus
	Norway maple	Acer platanoidies
Oak	Holm oak	Quercus ilex
	Turkey oak	Quercus cerris
Pear	European pear	Pyrus communis
	Plymouth pear	Pyrus cordata
Pine	European black pine	Pinus nigra
	Lodgepole pine	Pinus contorta
	Maritime pine	Pinus pinaster
Plum	Cherry plum	Prunus cerasifera
Spruce	Sitka spruce	Picea sitchensis
	Black spruce	Picea mariana
	Norway spruce	Picea abies
Willow	Weeping willow	Salix babylonica



Table 0.3: Native Large Shrubs

Shrub Group	Common Name	Scientific Name
Buckthorn	Alder buckthorn	Rhamnus frangula
	Purging buckthorn	Rhamnus cathartica
Dogwood	Common dogwood	Cornus sanguinea
Elder	Common elder	Sambucus nigra
Euonymus	Spindle	Euonymus europaeus
Seabuckthorn	Common seabuckthorn	Hippophae rhamnoides
Whitebeam	Rock whitebeam	Sorbus rupicola
Willow	Goat willow	Salix caprea
	Grey willow	Salix cinerea
	Purple willow	Salix purpurea
	Common osier	Salix viminalis
	Eared willow	Salix aurita



Appendix D. Tree Survey Schedule

Tag Number	Common Name	Life Stage	Height	Crown Spread (m)				Crown Height (m) and Direction				Stem _ Diameter	Nominal Radius of	RPA	Condition		BS5837 Category (Table 1)		Life _ Expectancy	Comments		
			(m)	N	E	S	W	N	Е	S	W	(mm)	circle (m)	m²	Crown	Stem	Basal	Physical	Category	Subcategory	(yrs)	Commento
1	Whitebeam spp	SM	3	3	3	3	3	1.8	1.8	1.8	1.8	295	3.54	39.37					В	2	20-40	Good form. Crowded canopy. Stands in metal tree grill. Scarring on stem.
2	Field Maple	SM	6	Ave	rage 1			Avei	age .8			60	0.72	1.63					С	2	<20	Very poor form. Pigeon in very dense upper part of crown. Maybe nesting.
3	London Plane	SM	6	3	3	3	3	4	4	2.2	2.5	368	4.42	61.26					В	2	40+	Pollarded. Large wound in sten on north side.
4	Lime	EM	13	2.5	Extends 3m from parapet edge	6	4		1.5			450	5.40	91.61					В	2	20-40	
5	Lime	EM	16	2	Extends to Middle of footway	1.5	6		1.4			453	5.44	92.83					В	2	20-40	
6	Lime	EM	14.5	2	Extends to Middle of footway	2	4		1.5			480	5.76	104.23					В	2	20-40	
7	Lime	EM	5	2	Extends to parapet edge -elevated bridgeside	2	1		1.4			333	4.00	50.17					В	2	20-40	Wound on stem at 1.2-1.5m
8	Lime	EM	10	5	Extends 3m from parapet edge	3	4		1.4			510	6.12	117.67					В	2	20-40	Wound at .5-1.5m
9	Lime	EM	11	6	Extends 3m from parapet edge	4.5	4		1.4			748	8.98	253.11					В	2	20-40	
10	Lime	EM	6	2.5	Extends 3m from parapet edge	2	1.5		1.4			559	6.71	141.36					В	2	20-40	Wound approx. 40cm at 3m.
11	Lime	EM	12	4	Extends 3m from parapet edge	3	4		1.3			489	5.87	108.18					В	2	20-40	Large deep wound at 1m. Sign of wood worm.
12	Lime	EM	13	3	Extends 3m from parapet edge	4	5		1.4			434	5.21	85.21					В	2	20-40	
13	Lime	EM	13	5	Extends 3m from parapet edge	3	5		1.6			485	5.82	106.41					В	2	20-40	
14	Lime	EM	14	5.5	Extends 3m from parapet edge	5	5		1.6			573	6.88	148.53					В	2	20-40	
15	Lime	EM	17	6	4m from parapet	6	5		1.6			600	7.20	162.86					В	2	20-40	
16	Lime	EM	13.5	5	4m from stem	4	4		1.5			554	6.65	138.85					В	2	20-40	



Appendix E.Root Protection Area

Table 5.4: Root Protection Areas calcualted in accordance with Table D.1 (annex D) of BS 5837:2012

14610 0:1:	Tiour Totootion Tiroac car	dantoa iii addoraanoo wi	tar rabio B.i (aim	10x B) 01 B0 0007 120 12
Tree	Species	# Stem Diameter (mm)	RPA Circle Radius (m)	RPA (m²)
T1	Whitebeam spp	295	3.54	39.37
T2	Field Maple	<u>60@2m</u>	0.72	1.63
T3	London Plane	368	4.42	61.26
T4	Lime	450	5.40	91.61
T5	Lime	453	5.44	92.83
T6	Lime	480	5.76	104.23
T7	Lime	333	4.00	50.17
T8	Lime	510	6.12	117.67
Т9	Lime	748	8.98	253.11
T10	Lime	559	6.71	141.36
T11	Lime	489	5.87	108.18
T12	Lime	434	5.21	85.21
T13	Lime	485	5.82	106.41
T14	Lime	573	6.88	148.53
T15	Lime	600	7.20	162.86
T16	Lime	554	6.65	138.85



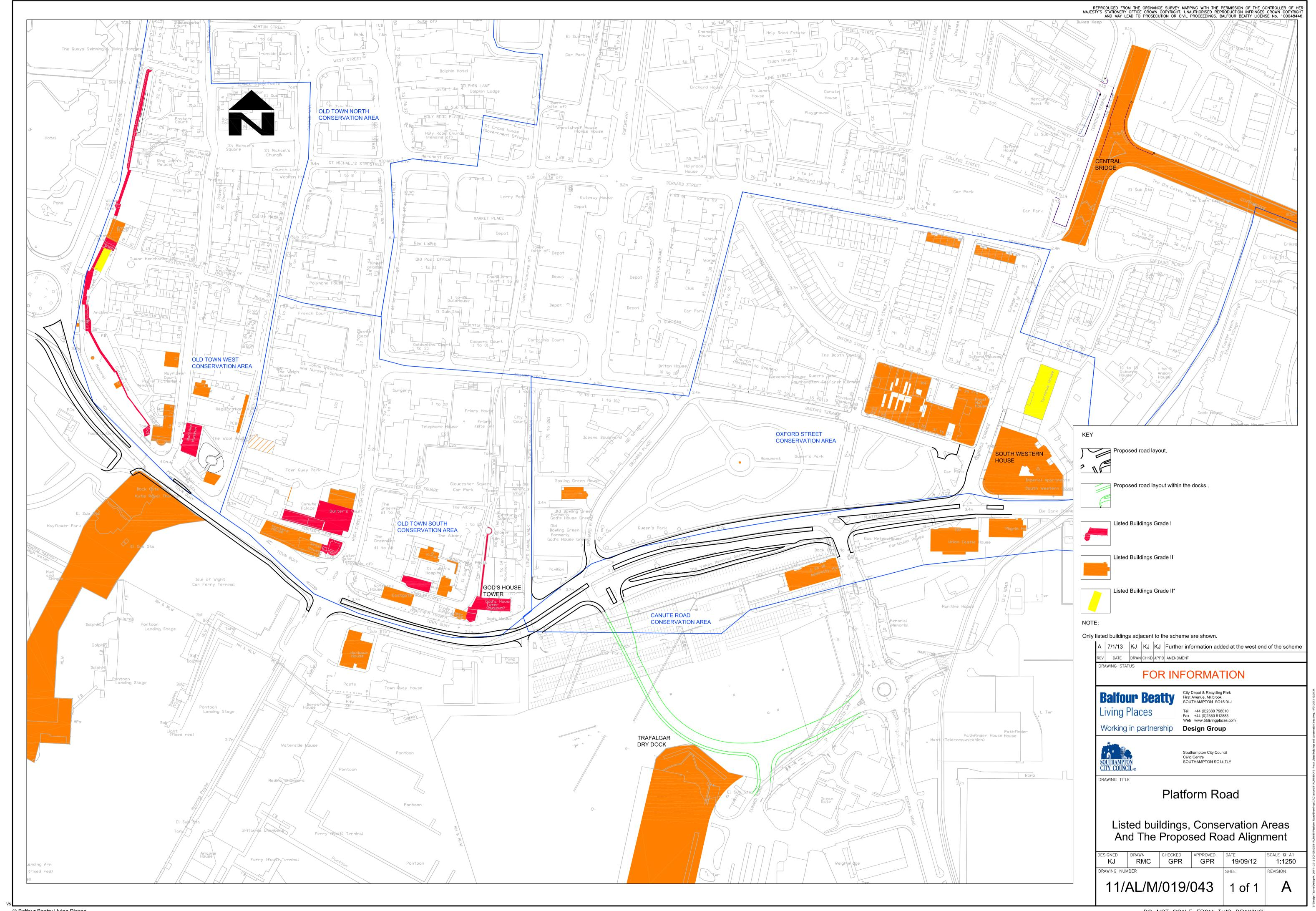
Appendix F. TPO and CA information

F.1. TPO information

No TPOs identified within or adjacent to Scheme Footprint.

F.2. Conservation Area information

No Conservation Areas were identified within the Scheme Footprint; however the Oxford Street Conservation Area boundary is located at the Terminus Terrace and Bernard Street junction as illustrated in Appendix F.





Appendix G. Glossary

Adventitious bud Adventitious buds develop from places other than a shoot at the tip of a

stem e.g. along a branch, often formed as a result of stress e.g. after

the stem is wounded or pruned

AGL (Above Ground Level) Terminology (prefixed by a measurement) stated within the Tree

Survey Schedule to reference the location/height of a particular tree

feature or tree part

Co-dominant stem A stem that has grown in direct competition to the main stem and which

has formed a substantial size influencing the appearance of the tree

Crown LiftThe removal of the lowest branches, usually to a specified height. It can

be used to allow more residual light and greater clearance underneath

the canopy for vehicles etc.

Dieback Where branches are beginning to show signs of death usually at the

tips of the crown

Epicormic growthSmall branches that grow in uncharacteristic clusters around the base

of a tree, usually as a result of bad pruning or other stress factor

Etiolated Tall, thin tree which has extended vertically without substantial lateral

development. Usually as a result of competition for light from other

species

'Hung up' branch A branch which has become detached from the tree but is prevented

from falling to the ground by the presence of other branches within the

crown

Included bark Where the bark on two adjoining branches or stems is growing tight

together, forming a joint with limited physical strength

ms A multi stemmed tree

Pollarding A method of tree management in which the main trunk of the tree is cut

at a particular height, and the resulting branches are then cropped on a

regular basis

Occluded wound The growth of a wound with (callus) tissue produced subsequently

RPA (Root Protection Area) The theoretical rooting area of a tree defined by BS5837:2005 Trees in

Relation to Construction - Recommendations

Topping Topping is a form of pruning that removes terminal growth leaving a

'stub' cut end. Topping causes serious health problems to a tree



Appendix H. References

British Standard BS 5837:2012 Trees in Relation to design, demolition and construction – Recommendations; April 2012; ISBN 978 0 580 69917 7

British Standard BS 3998:2010 Recommendations for Tree Work; Third (present) edition, December 2010; ISBN 978 0 580 53777 6

The National Joint Utilities Group, Issue 1 – 8th October 2007, Volume 4 - Guidelines for the Planning, Installation and Maintenance of Utility Apparatus in Proximity to Trees

Arboricultural Association, 1991, Leaflet 4 - Tree Management